


#### PRESENTED BY



#### 5,069 Acres – Eucalyptus, Irrigation Wells Brannin Road, Corning, CA 96021



- » 5,069 +/- acres of irrigated land planted to Eucalyptus.
  - » Loacted within an Opportunity Zone.
  - » 86% of the land is made up of class 4 soils.
- » Parcel includes 16 irrigation wells and 14 pump stations.
- » 10 out of 36 of the parcels are within the Williamson Act

## 5,069 +/- Acres Eucalyptus - Irrigation Wells



# 5,069 +/- Acres Eucalyptus - Irrigation Wells

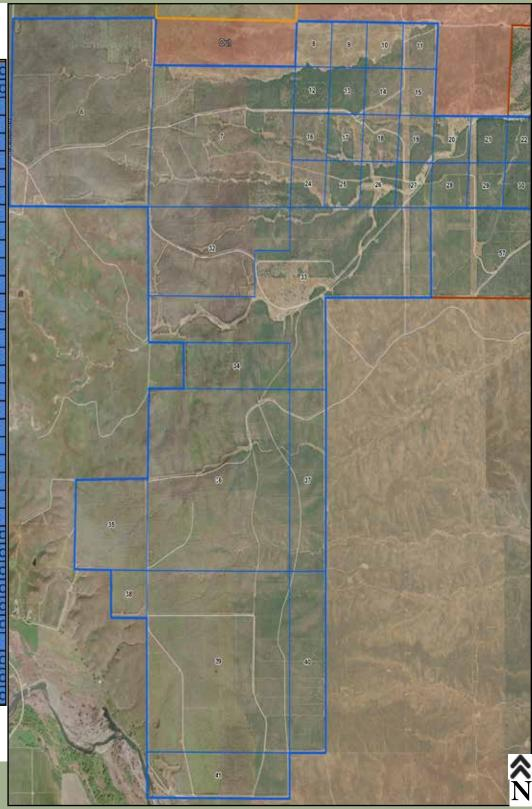




#### **Property Maps**

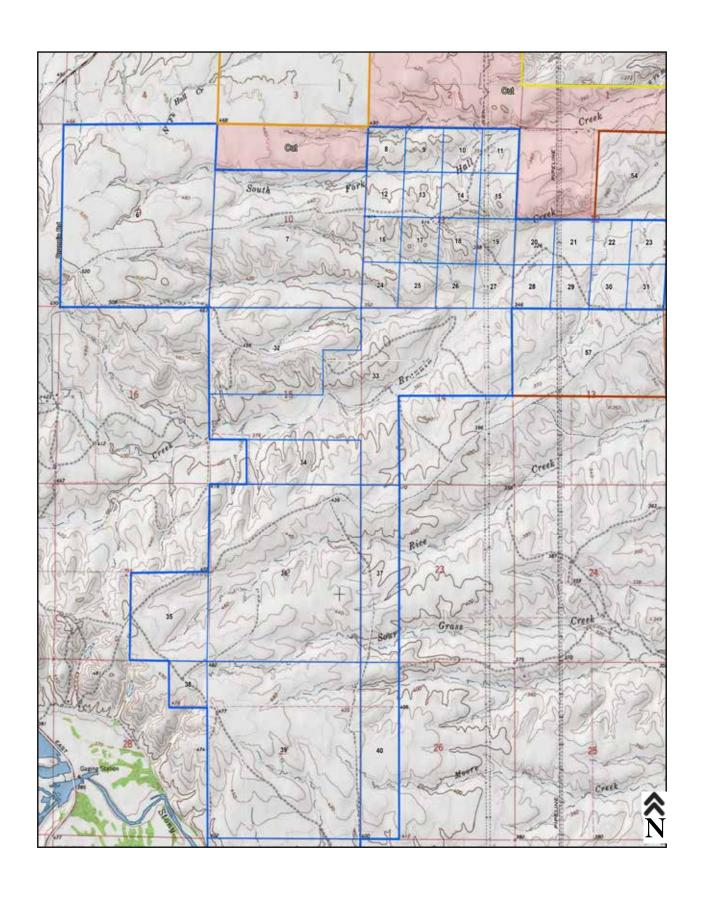
Parcels location has access to Brannin Rd and Black Butte Rd.

6	085-090-012-000	650.39 AC
7	085-100-008-000	488.04 AC
8	085-100-022-000	40.21 AC
9	085-100-030-000	40.21 AC
10	085-100-024-000	40.26 AC
11	085-100-033-000	40.26 AC
12	085-100-014-000	40.21 AC
13	085-100-018-000	40.21 AC
14	085-100-015-000	40.26 AC
15	085-100-026-000	40.26 AC
16	085-100-023-000	40.20 AC
17	085-100-031-000	40.20 AC
18	085-100-025-000	40.34 AC
19	085-100-036-000	40.35 AC
20	085-100-019-000	40.70 AC
21	085-100-021-000	40.70 AC
22	085-100-020-000	41.00 AC
23	085-100-029-000	41.01 AC
24	085-100-016-000	40.20 AC
25	085-100-032-000	40.20 AC
26	085-100-017-000	40.34 AC
27	085-100-037-000	40.35 AC
28	085-100-027-000	40.70 AC
29	085-100-034-000	40.70 AC
30	085-100-028-000	41.00 AC
31	085-100-035-000	41.01 AC
32	085-160-001-000	280.00 AC
33	085-160-002-000	600.00 AC
34	085-160-003-000	120.00 AC
35	085-150-014-000	160.00 AC
36	085-160-009-000	640.00 AC
37	085-160-010-000	160.00 AC
38	085-230-006-000	40.00 AC
39	085-250-001-000	640.00 AC
40	085-250-003-000	160.00 AC
41	085-250-008-000	160.00 AC

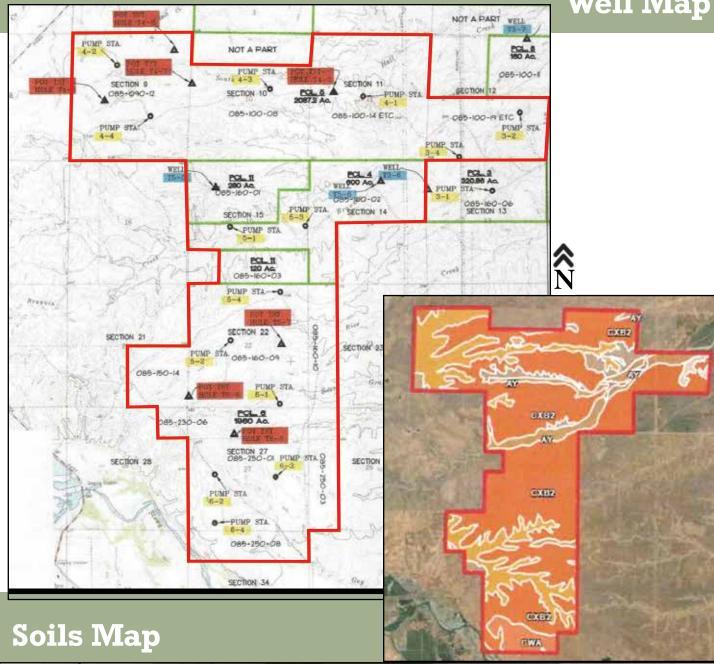


Parcel Map

## **Topography Map**



#### Well Map



SOIL CODE	SOIL DESCRIPTION	ACRES	. %	CPI	NOCPI	CAP
CHR	Corning-Newville gravelly loams, 3 to 10 percent slopes , eroded	3300. 27	65.02	o	25	46
Cyth	Corning-Redding gravelly loams, 0 to 5 percent slopes	908.8 6	17.91	a	24	40
Av.	Arbuckle graveily loam, clayey substratum, channeled	345.9 1	6.81	0	26	3s
N/D2	Newville gravelly foam, 10 to 30 percent slopes, eroded	257.3 8	5.07	a	17	60
Cw4:	Corning gravelly loam, D to 3 percent slopes, MLRA 17	166.2 1	3.27	o	30	40
Rb	Red Bluff foam, 0 to 3 percent slopes, MLRA 17	43.25	0.85	0	36	36
10	Riverwash	33.39	0.66	G	-	8
Rg	Red Bluff gravelly loam, 0 to 3 percent slopes	8.48	0.17	G	42	35
N/82	Newville gravelly loam, 3 to 10 percent slopes, eroded	6.71	0.13	0	21	40
N/E2	Newville gravelly loam, 30 to 50 percent slopes, eroded	5.38	0.11	o	5	60

### WESTERN AGRICULTURAL SERVICES AND

#### AG-LAND INVESTMENT BROKERS

# 5,069 Acres – Eucalyptus, Irrigation Wells Brannin Road, Corning, CA 96021

**Property**: 5,069 contiguous acres located off Brannin Road of the Corning City limits, within the unincorporated Tehama County. The property consists of irrigated land primarily planted to Eucalyptus.

**Location:** This parcel group is located about 5 miles southwest of Corning.

**Water**: The land is within the Corning sub-basin of the Sacramento Valley groundwater basin designated as a high priority basin. It has 16 irrigation wells, 14 with pump stations. See attached well map.

**Soils**: Per Natural Resource Conservation Services nearly 86% of the soils are rated Class 4, 8% rated Class 3 soils with the balance rated Class 6 or higher. The primary soil type is Corning-Newville gravelly loams, 3 to 10 percent slopes. See attached soils map.

**Zoning**: This parcel group is comprised of (36) contiguous assessor parcels. Zoning is AG-2, Agricultural – 20 acre minimum. 10 of 36 parcels are enrolled with the Willamson Act. See attached schedule of Assessor Parcel Numbers.

**Opportunity Zone**: A portion of 1 of 36 parcels within this group is currently within an Opportunity Zone. Buyers are advised to research if other parcels could be added to the Opportunity Zone and should consult with their tax advisor for potential benefits.

Mineral Rights: Oil, gas, mineral & water rights owned by Seller to transfer to Buyer.

**Depreciation:** Improvements such as the trees, wells and irrigations systems may offer prospective Buyer's deprecation advantages.

**Comments:** Sellers require all Buyers to be prequalified and sign Confidentiality and Non-Disclosure and Property Access Agreement. Additional acreage is available.

**Showing**: Call Listing Broker, 24 hour notice, Listing Broker to accompany

# WESTERN AGRICULTURAL SERVICES AND AG-LAND INVESTMENT BROKERS

**Listing Price:** \$28,489,500 cash to Seller, \$5,619/acre using 5,069 deeded acres

Listing Brokers: Western Agricultural Services

P. O. Box 817, Fall River Mills, CA 96028 Jim Rickert, DRE 00476528, (530)949-1078 Kasey Stewart, DRE 01399535, (530)510-2150

AG-LAND Investment Brokers

P. O. Box 896, Red Bluff, CA 96080

Bert Owens, DRE 01707128, (530)524-4900 Sam Mudd, DRE 01710463, (530)949-4054

#### - CONTACT US TODAY -





Jim Rickert DRE 00476528 Cell Phone (530)949-1078



Kasey Stewart
DRE 01399535
Cell Phone (530)510-2150





Bert Owens DRE 01707128 Cell Phone (530)524-4900



Sam Mudd DRE 01710463 Cell Phone (530)949-4054